

BARROW, ALASKA

Welcome to our home, 330 miles above the Arctic Circle, where the traditions of the ancient, Iñupiag culture remain at the center of life in the modern world.

Welcome to Ukpiagvik!

- ◆ In JANUARY and FEBRUARY experience Kivgiq, the unforgettable MidWinter Festival or "Messenger Feast" a three-day celebration of dance, song and bartering that brings Inuit from across the North Slope, Russia, Canada and Fast Fact: The world Iglu [Igloo] Greenland together to renew family ties and share age-old traditions. Kivgiq is not an annual event. Contact the North Slope Borough Mayor's Office (907) 852-0200 or the Iñupiat Heritage Center (907) 852-4594 for more information.
- ♦ Bundle up for a week-long spring festival in the snow during Piuraaġiaqta [pee'-ur-ahg'-ee-ahk-taa'] in APRIL. Enjoy the parade, maklak [muck-luck] races, igloo building, dog mushing and geese-calling contests; snow machine races, golf Beaufort seas, there is almost always a on the lagoon ice and other activities. Contact the City of Barrow (907) 852-5211 for more information.
- → Travel to the arctic in MAY, JUNE & JULY when the lush tundra is alive with over 185 species of birds including snowy owls, jeagars, swans & arctic terns. Birds are easy to see on this treeless land, where they nest and hunt on the tundra. Bird Fast Facts: Whaling captains schedule watchers flock to Barrow every year. Visit the birding station at Pepés Restaurant & contact the Iñupiat Heritage Center or local hotels for a list of available tours including those provided by Tundra Tours & AAA Tours (see ads).
- → Plan your trip to the USA's most northern community in JUNE when villagers celebrate Nalukataq [nah-loo-kah- 10 days or so before a festival. tahk,] or blanket toss festival, which marks the end of a safe and successful whaling season. There may be more than one Nalukataq. Contact the City of Barrow or the Iñupiat Heritage Center for more information.
- → During JULY and AUGUST Barrow residents often go with relatives and friends from other villages to areas where wild salmon berries, blue berries, black berries and cranberries are plentiful and grow right on the ground. Autumn comes early to the arctic, so prime berry picking is short.
- ◆ Visit us in NOVEMBER through MAY during the awe-inspiring winter, or enjoy the sun-washed evening hours of agreements. spring, and take a dog sled ride across the sea ice, past icebergs the color of blue topaz.
- → In DECEMBER spend the holidays watching Eskimo games which require traditional feats of skill and physical prowess developed long ago to prepare our people for survival in the north. Welcome the new year at the edge of the Chukchi Sea, near the famous whale-bone arch – and wear your warmest clothes to watch the annual fireworks display.
- ♦ Visit the Iñupiat Heritage Center, discover collections of Iñupiaq Eskimo artifacts and crafts there and at other locations the culture, obey the laws and refrain in town, and take available tours to learn how things like drinkable water, modern housing and health care are provided in this remote land, where supplies must be flown or barged in. Learn about the globally important, scientific studies taking displays around town and learn about place on the North Slope too. Enjoy Barrow's restaurants, stores and hotels; see traditional Eskimo Dancing, catch a efforts to protect our heritage. glimpse of arctic wildlife and learn about the ways of the whaling culture. For longer visits, or if you are moving to Barrow, Fast Fact: The sea ice, even if it looks check out the amenities provided by the City of Barrow (see ad.)

means house or dwelling. An iglu is not only a temporary shelter made of blocks

Fast Fact: Because Barrow lies at the meeting point of the Chukchi and the breeze, which keeps mosquitoes away but be prepared to deal with mosquitoes when you go out on the tundra.

the Nalukataq festivals, and the whole community is invited to attend and share the bowhead whale meat and delicacies prepared by the crew's families in the

Fast Fact: The brief summer season produces many types of traditional edible and medicinal plants.

Fast Fact: April and May is spring whaling season, governed by traditions thousands of years old, scientific guidelines and international

Fast Fact: Because the sun is high in the sky 24 hours a day in the summer Barrow does not have a fireworks show

Fast Fact: The Iñupiat have lived on this land for centuries Please respect from digging for artifacts in and around Barrow, Instead, we welcome you to see

completely frozen, it constantly moving and changing.

Helpful Hints

Weather in Barrow can change within minutes, so having a jacket, hat and gloves is a good idea no matter the season. Be prepared for severe winter weather September through May when you should have a heavy coat, hat, gloves, warm boots and face covering. During "breakup" in the spring, birders who wish to walk on the tundra should pack rubber boots. Summer temperatures in Barrow vary widely, but average about 40 degrees Fahrenheit.

The arctic is a wild place. Depending on the season, visitors who venture out on the tundra or along the beach may glimpse polar bears, arctic fox, seals, gray whales, killer whales or the great bowhead whale - which is at the center of the Iñupiaq culture. Use common sense & do not hike away from town or venture onto the sea ice alone. So that someone knows where to find you in case of unexpected bad weather or a mishap, notify the North Slope Borough Police Department or North Slope Borough Search & Rescue (see ads) of your plans before you head away from town on a hike, 4-wheeler excursion or boat ride.

Photos courtesy John Gleason

For much of the year, shorefast ice covering the ocean can extend for many miles. Contact the Iñupiat Heritage Center, the City of Barrow or your hotel for information about taking thrilling dog-sled rides on the sea ice and across the open landscape -- or take summer birding tours in a vehicle with tracked wheels specially designed to move over the land without damaging the fragile tundra. Another option is to take a tour to Point Barrow, the northern-most spot on the North American Continent! Newcomers should never go out on the ice alone, but rely on guides with proper equipment and knowledge of the area.

Paġlagivsigin! We Welcome You!

Discover the Iñupiat Heritage Center, a community gathering place where the history, language and traditions of the Iñupiat are shared with visitors and North Slope residents.

The philosophy behind the Iñupiat Heritage Center is based on the "gargi" [khaar'-ghee] or community house, where many village activities traditionally took place. Among its amenities, the Iñupiat Heritage Center offers a fine museum, a traditional workshop and a growing collection of artifacts, archives and displays. The Center is used as a venue for scientific studies, academic course work and repatriation of artifacts and photos from museums and collectors around the world.



In addition to their other cultural preservation efforts, staff members, volunteers and representatives from the North Slope Borough School District, Ilisagvik College, the North Slope Borough, City of Barrow, Alaska Eskimo Whaling Commission and other agencies work with elders, local historians, hunters, anthropologists, biologists and other scientists to preserve, identify, document and catalog cultural knowledge and artifacts.

We invite you to come and experience some of the deep history of the


- Meet the commercial whalers who sailed from New Bedford, Massachusetts to hunt the bowhead whale during the tumultuous period of early Euro-American contact.
- Learn about the methods of contemporary subsistence whaling and the scientific contributions of Iñupiat hunters that helped make the bowhead whale the best studied population of arctic whales.
- Examine the dramatic climate changes that have shaped, and continue to shape, life above the arctic circle.
- · View the North Slope Borough's collection of mounted indigenous birds and watch our craftspeople carve walrus ivory, etch bowhead whale baleen, create beautiful jewelry and other works
- Watch our Iñupiat Dancers perform ancient dances that tell stories, accompanied by the throbbing rhythm of traditional drums.
- Treat your senses to the expression of our language, Iñupiaq.
- Learn about the other North Slope villages and the opportunities

The Iñupiat Heritage Center Welcomes You!

This edition of the Barrow Visitor's Guide was made possible, in part, by support from:

- ECHO
- · Arctic Slope Regional Corporation
- · City of Barrow
- North Slope Borough School District
- NSB Planning Department, Division of Iñupiat History, Language & Culture
- · NSB Planning Department, GIS Division

This event is partially, or completely, funded by ECHO, Education through Cultural and Historical Organizations, CFDA 84.215Y. The purpose of ECHO programs is to amplify educational benefits, foster greater appreciation of local and national history, and assist communities in maximizing the social benefits of new technologies.



Quyanaqpak! [Quhoo'-yan-ahk'-pahk] "Thank you very much!"

Hiking Trips in the Barrow Area

→ Fresh Water Lake:

Visitors prepared for any type of weather may enjoy venturing away from town along the roads leading to Fresh Water Lake (#5 on map, other side,) one of the original sources of drinking water for the village. You'll pass by satellite dishes tilted almost parallel to the ground because we are so far north. Next you'll pass Imaigsaun Cemetery (6) where remains of ancestors recovered during excavations at the many archaeological sites around Barrow have been respectfully reburied. Here is the final resting place of the famous "Frozen Family," recovered from Mound 44 (3) in the early 1980s. Also at rest here are the remains of a prehistoric girl discovered in an eroding bluff in 1994. Since no trees grow in the arctic, the 185 species of birds that migrate to the area in the spring and summer nest on the tundra and can easily be seen and photographed. In the summer, be sure to bring bug spray to ward off mosquitoes! Another popular bird-watching destination is along Cakeater road (44.) Contact the North Slope Borough Department of Wildlife for more information: (907) 852-2611 (ext. 350.)

→ Will Rogers & Wiley Post Crash Monument and "Hollywood":

Along the coast of the Chukchi Sea, trek or take rented ATV's 13 miles (each way) to the monument marking the site were America's beloved Will Rogers, along with pilot Wiley Post, died when their small aircraft crashed in 1935 (42.) A second monument is located next to the City of Barrow Visitor's Center (1) across from the airport. On the hike to the crash site, you will pass the area where the Walt Disney movie "Track of the Giant Snow Bear" was filmed. This area is known to locals as "Hollywood." The all-day hike to the Rogers/Post monument is strenuous. Walking on the mushy tundra or on the pebbly beach requires the right kind of footgear. Hikers should carry water, food, extra clothing – and are encouraged to notify the North Slope Borough (NSB) Police Department (907) 852-6111 or NSB Search & Rescue (907) 852-2822 of excursion





There are two Iñupiaq spellings for Barrow: Ukpiagvik & Utqiagvik The name means "Place to hunt snowy owls"

very quickly. Ask about checking out a personal locator which like most other roads in Barrow is unpaved. Bring beacon. If traveling on 4-wheelers or on snow machines, be binoculars and look for caribou and arctic fox. In summer, sure to take extra gasoline.

▶ Ilisagvik Campus, BASC, and Arctic Science Facilities, **Shooting Station & Point Barrow:**

Barrow, the most northern point in the United States and the site of the old village of Nuvuk (26.) The old Naval Arctic Research Laboratory (NARL) underwent renovation in 1994 and became the home of Ilisagvik – a college (24) for North Slope residents complete with dormitories. Often still referred to as NARL, the complex is also home to Barrow Arctic Science Consortium (BASC) and other science facilities. There is a cafeteria and a bookstore in the main building. As you continue along the ocean road, you will pass a subsistencehunting summer campsite known as Shooting Station or Pigniq (26.) Families have camped in this area over the centuries, hunting waterfowl, seals and other wildlife. Adventurers will continue past the end of the road on the narrowing landscape until it ends at the Point. Please do not disturb archaeological materials. When ice is near shore during any season, watch for polar bears. If you see one, leave the area immediately. These wild animals are extremely dangerous. For tours and information about traveling on UIC lands, contact AAA Tours (907) 852-3800 or visit www.ukpik.com.

♦ Cakeater Road:

In the spring and into summer, skies increasingly brighten until the sun hovers above the horizon for 84 days in a row. Hikers and birders can see snowy owls, swans, snow buntings, ducks, arctic terns and many other birds nesting on the wide open tundra. At least 185 species of birds migrate to the Barrow area. Cakeater Road (44) is also known as Gas Well Road because of the natural-gas wells that provide energy to Barrow. Cakeater Road begins just east of the Browerville (east) side of Barrow. Many local residents enjoy riding snow

plans in case of emergency. The weather up here can change machines, all-terrain vehicles or bicycles along this road, enjoy the beauty of "arctic cotton" and tiny wildflowers. In spring, the tundra is lush and sparkling wet, so hikers should wear waterproof boots. Remember: When hiking away from Barrow, be sure to let someone in town know your destination Another strenuous, full-day hike is the trek to famous Point and estimated time of return. Mosquitoes are rarely a problem in town because ocean breezes keep them away. However, be sure to bring plenty of bug spray to protect your self against pesky mosquitoes – jokingly referred to as Alaska's state bird! Discover the wild beauty of the arctic on these hikes, all of which take half a day or longer.

NORTH SLOPE TRIVIA

- Eight villages dot the landscape of Alaska's arctic including Anaktuvuk Pass, Atqasuk, Barrow, Nuiqsut, Kaktovik, Point Hope, Point Lay and Wainwright.
- Barrow is the seat of government for the North Slope Borough, the largest municipality in the world, covering 89,000 square miles of arctic territory.
- The North Slope Borough has a population of just over 7,500. Of that number, approximately 4,700 live in Barrow.
- Residents and non-residents alike also work year-round at Umiat and at the oil industry facilities in Prudhoe Bay and along the James Dalton Highway (formerly called the Haul Road.)

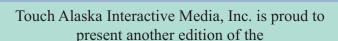


Photo courtesy John Gleason

- People of all races and backgrounds live in Barrow, but the population is approximately 65% Iñupiat (as of the 2000
- Barrow is 1200 miles from the North Pole.
- **→** ATTENTION PILOTS: For information about Barrow's Wiley Post-Will Rogers Memorial Airport, visit www.alaska.faa.gov.

IÑUPIAQ VOCABULARY LESSON

- Agviq [ahgh-vickh] bowhead whale
- Aiviq [aye-veeckh] walrus
- Nanuq [nan'-ook] polar bear
- Niġliq [nig' lickh] goose
- Siqiñiq [sickh-in-ickh'] sun Photo courtesy John Gleason



Barrow Visitor's Guide

Many thanks to the advertisers, sponsors and everyone in the community who provided support including Fannie Akpik of Ilisagvik College who helped ensure accuracy, Beverly Hugo and Diana Martin of IHLC and the Iñupiat Heritage Center for providing historical photos, and Paul McNeil of the NSB GIS Division for updated map information. Thanks also to all the people who submitted photos for consideration and to everyone who provided additional assistance in making this guide possible.

Quyanaqpak! "Thank you very much!"



Interactive Media, Inc. 1621 Sampson St. • Butte, MT 59701 • USA


© 2006 Touch Alaska Interactive Media, Inc

Cover photos courtesy

Polar bear - Teri Andreason • Welcome sign - Touch Alaska Jacob Adams Crew - John Gleason



Promoting commercial, industrial and other business activities that enhance Iñupiat cultural and economic freedoms. ASRC, working for a strong tomorrow. arctic rlope regional corp.



WELCOME TO BARROV The Northern Most City in North America!

NJOY: Piuraaġvik "Place to Play upiqpak "Big Tent" Hockey Rink Barrow Roller Rink Boys & Girls Club of the Arctic Slope

City of Barrow • PO Box 629 • Barrow AK 99723 • (907) 852-5211









KBR IE

680 AM / 91.9 FM • www.kbrw.org

P.O. Box 169 • Barrow, Ak. 99723 (907) 852-5311

The Arctic Slope Telephon


Serving the North Slope since 1977

1-800-478-6409

LOCAL TELEPHONE - LONG DISTANCE - WIRELESS - INTERNET ACCES

Barrow 1078 Kiogak Street

The Next Stage



Arctic Science

rrow Arctic Science Consortiun

enn Sheehan, Executive Director

Airport Inn

Phone: 907-852-2525

Fax: 907-852-2528

Growing

logethe

(907) 852-4881

1815 Momeganna Barrow, AK 99723

Family

Medicine **Service**

Serving the People of the

North Slope

(907) 852-7368

5723 B Street

Barrow, AK 99723



Paġlagivsi - Welcome!

Mayor Edward S. Itta

It's cool to work for the

NSB Police Department.

Call us about a career. (907) 852-0311

www.north-slope.org

Aivik Street 804 - 829

1018A

CHUKCHI SEA



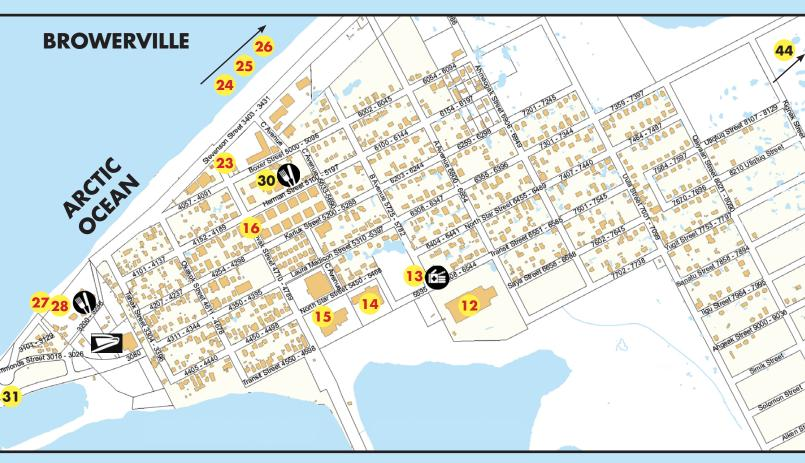
Uŋalaq

Anuģi - Wind

Kanagnaq


Kiluagnaq























Car Rentals • 907-852-2700 ntroducing a new fleet of fine vehicle **AAA Tours • 907-852-3800**

Professional Tours by Local Guides

www.ukpik.com

39 Pisokak Street 251 - 290 227 - 243 201 - 219 **Mar** 852-4222 Will Rogers/Wiley Post Monument & Barrow sign post 13. Arctic Family Medicine 25. Dew Line • U.S. advanced radar warning system 34. Wells Fargo Bank 14. Senior Center 1-28 Bus Tour Route

Nancok Street 1500 - 1548

1602 - 1630

1703 - 1725

Kongek Street 1300 - 1342

west side of town Whale Bone Arch

28. Brower's Restaurant • Historic whaling station, also site of launch of 1st International Polar Year, 1881

30. Northern Lights Restaurant 31. Nalukataq site • Blanket toss whaling festivals

A Note about Transportation:

FOOD FICE POST OFFICE

North Slope Borough Police Department (907) 852-6111 • Emergency: 911 North Slope Borough Search & Rescue Personal Locator Beacons (PLBs) available for checkout

Useful Telephone Numbers:

2566 2576 2588

(907) 852-2822 National Weather Station at Barrow • (907) 852-6484

When calling one of the many cab companies in Barrow, you don't need to know street names, only house numbers or

32. Top of the World Hotel / Tundra Tours 33. Pepe's North of the Border Restaurant • Birding station

43. Will Rogers/Wiley Post crash site & "Hollywood" 44. Cakeater Road • Bird watching & Barrow Environmental Observatory

24. Ilisaġvik College • Barrow Arctic Science Consortium

Arctic Coast Trading Post • Farthest north grocery store in USA

Ogrook Street 336 - 396

Okpik Street 1634 - 1680

Ogrook Street 1728 - 1755

40

Barrow Utilities & Electric Cooperative (BEUCI) KBRW Radio • 680 AM / 91.9 FM Samuel Simmonds Memorial Hospital Barrow City Hall • Tupiqpak "Big Tent" hockey rink Arctic Slope Regional Corporation Piuraaġvik "Place to Play" athletic center NSB Police Department Ipalook Elementary School Gas station

308 - 322

15. Iñupiat Heritage Center • IHLC Office

Presbyterian Church • Est. 1898

NSB Administration Building

Barrow Visitor's Center · Semi-seasonal Mound 44 "Ukkuqsi" • Archaeological site

Original settlement · Sod house mounds Fresh Water Lake • Great place for bird watching

Barrow "Imaiqsaun" Cemetery & Barrow antenna farm Barrow High School • Home of the "Whalers"

12. Hopson Middle School

29. Isatquaq "Middle Lagoon" • Site of Piuraaģiaqta

Barrow Taxi Commission.

1683 - 1695

1764 - 1776

26. Piġniq "Shooting Station", Old village site of Nuvuk & famous Point Barrow • The Point is approximately 11 miles from far

35. NSB School District Admin. Bldg. 36. Sam & Lee's Restaurant 37. Osaka Restaurant

38. National Weather Service Station 39. Arctic Pizza 40. King Eider Inn

41. Airport Inn 42. UIC Car Rentals & AAA Tours

1795 1797

Okpik Street

the name of the business/organization you are traveling to. No tips are expected. Cab fare prices are set by the City of